

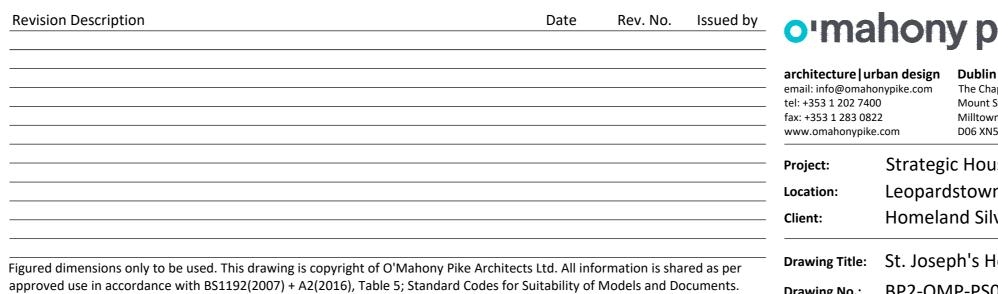
SURVEY PLAN: GROUND FLOOR LEVEL - SCALE 1:100

DENOTES EXISTING CONCRETE FLOOR (existing timber floor otherwise throughout)

#### NOTE:

- ORIGINAL SURVEY INFORMATION FROM MURPHY SURVEYS. DRAWING ASSEMBLED BY O' MAHONY PIKE
- DRAWINGS TO BE READ IN CONJUNCTION WITH CONSERVATION ARCHITECTS REPORT

### ST. JOSEPH'S HOUSE - SURVEY - GROUND



# omahony pike

Project Lead: DM Drawn By: CPI 26 South Mall Mount St. Anne's Cork City Model No.: BP2-OMP-PS01-GF-DR-A-1400 Milltown, Dublin 6 Co. Cork Planning T12 R2RV Ireland Purpose:

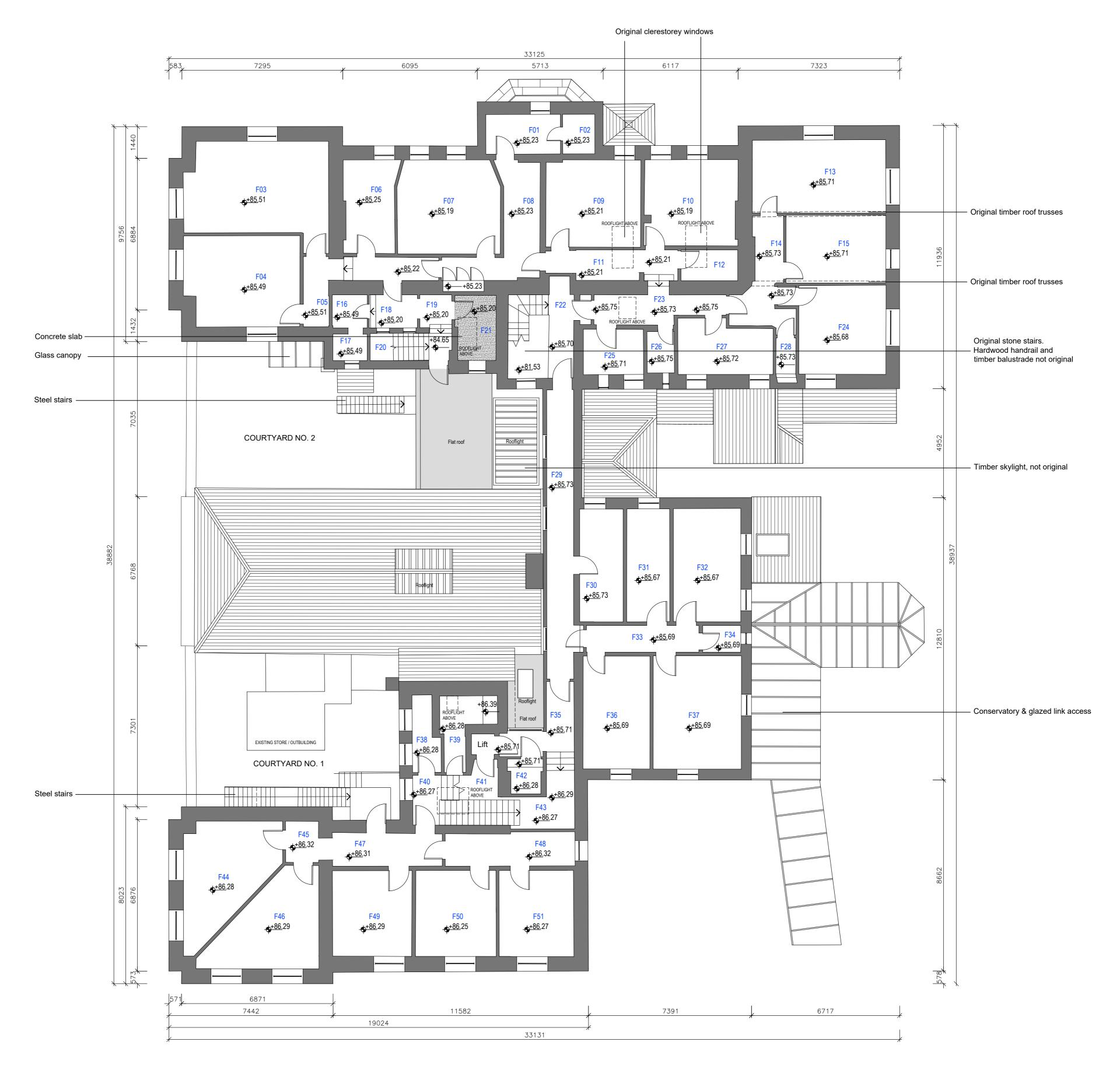
Project No.: 1611A

Scale @A1: 1:100 **Date Printed: 24.09.2021 Current Rev.:** 

www.omahonypike.com D06 XN52 Ireland Strategic Housing Development at St Joseph's House and Adjoining Properties Project: Leopardstown Road, Dublin 18 Location:

Drawing Title: St. Joseph's House - Survey Plans - Ground Floor BP2-OMP-PS01-GF-DR-A-1400

Homeland Silverpines Ltd.



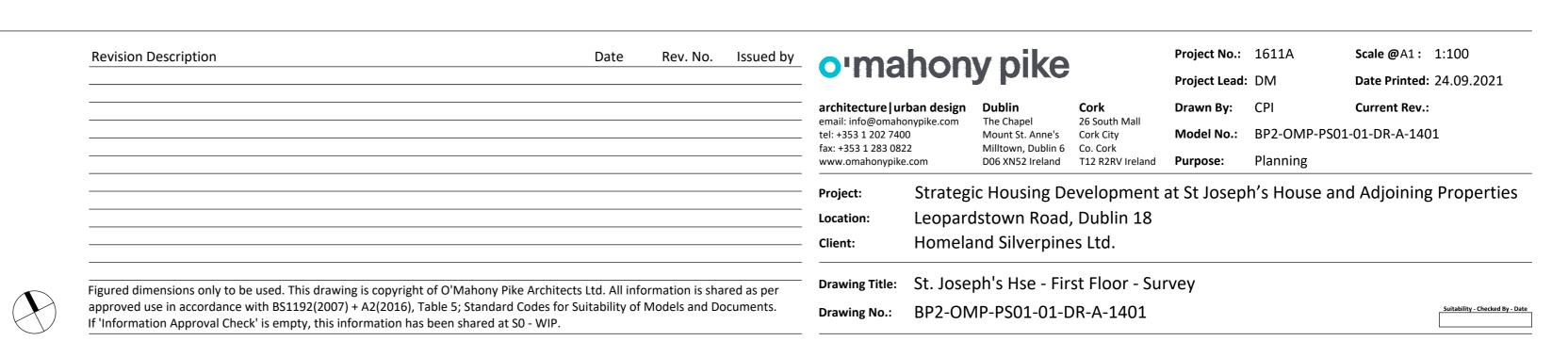
SURVEY PLAN: FIRST FLOOR LEVEL - SCALE 1:100

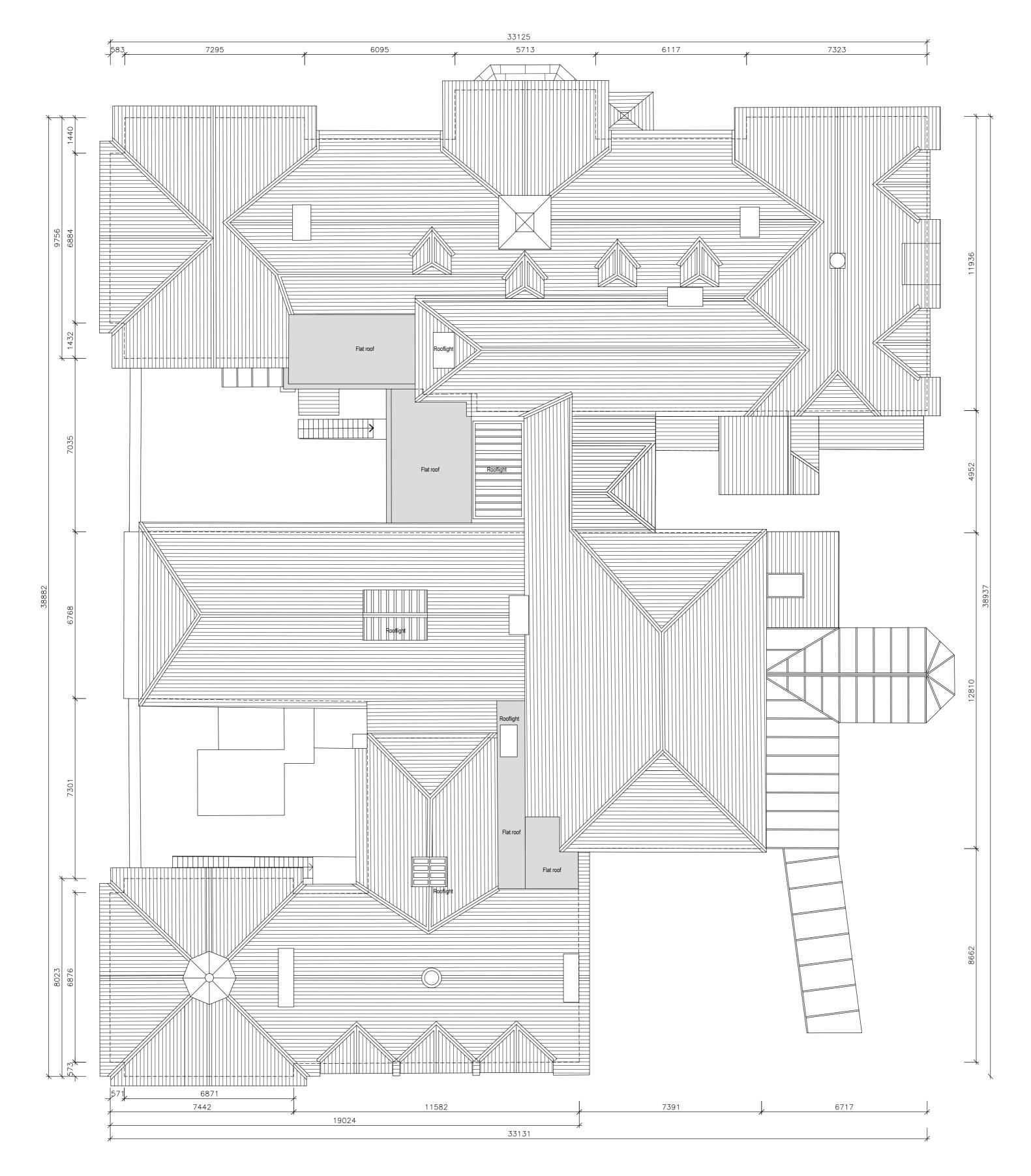
DENOTES EXISTING CONCRETE FLOOR (existing timber floor otherwise throughout)

#### NOTE:

- ORIGINAL SURVEY INFORMATION FROM MURPHY SURVEYS. DRAWING ASSEMBLED BY O' MAHONY PIKE
- DRAWINGS TO BE READ IN CONJUNCTION WITH CONSERVATION ARCHITECTS REPORT

## ST. JOSEPH'S HOUSE - SURVEY - FIRST



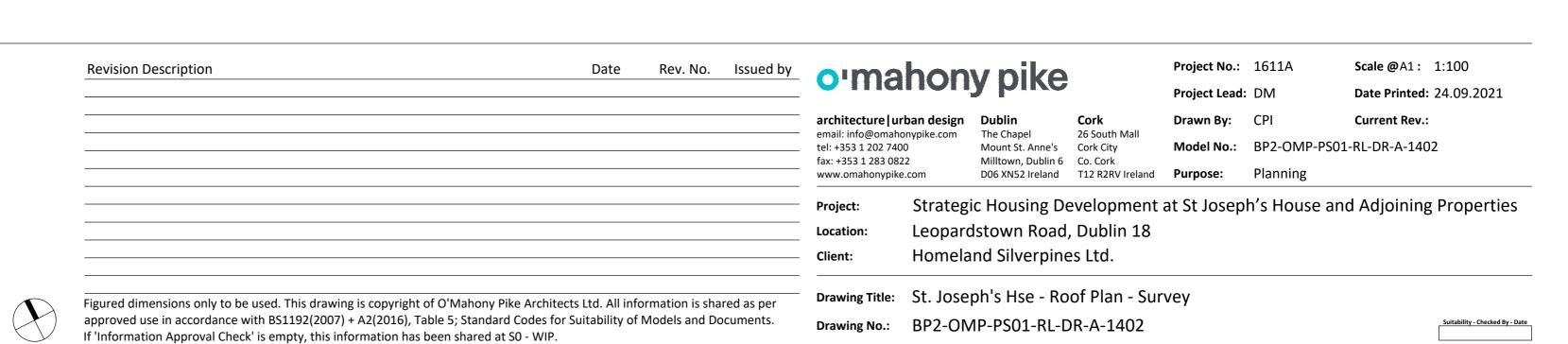


SURVEY PLAN: ROOF PLAN - SCALE 1:100

#### NOTE:

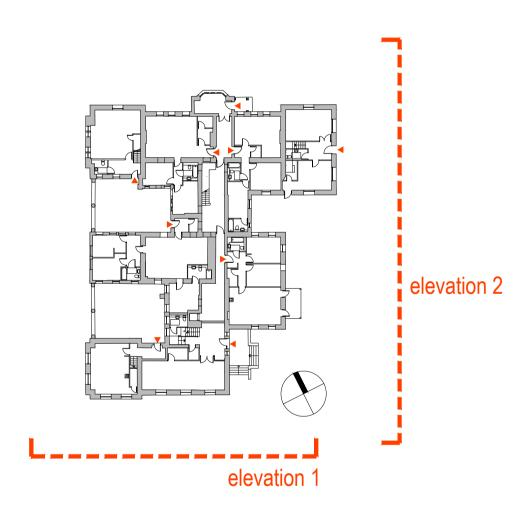
 DRAWING ASSEMBLED BY O' MAHONY PIKE
 DRAWINGS TO BE READ IN CONJUNCTION WITH CONSERVATION ARCHITECTS REPORT

# ST. JOSEPH'S HOUSE - SURVEY - ROOF





SURVEY ELEVATION 01 - SOUTH WEST SCALE 1:100



#### NOTE:

- ORIGINAL SURVEY INFORMATION FROM MURPHY SURVEYS.
- DRAWING ASSEMBLED BY O' MAHONY PIKE
  DRAWINGS TO BE READ IN CONJUNCTION WITH CONSERVATION ARCHITECTS REPORT



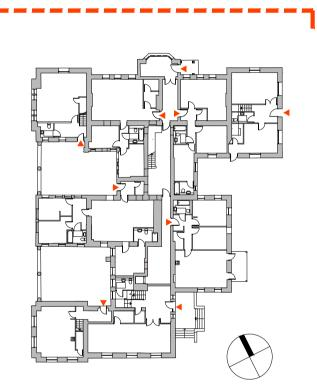
SURVEY ELEVATION 02 - SOUTH EAST SCALE 1:100

#### ST. JOSEPH'S HOUSE - SURVEY ELEVATIONS - SHEET 1 OF 4

Revision Description Date Rev. No. Issued by	o·mahony pike				Project No.: 1611A  Project Lead: DM		Scale @A1: 1:100  Date Printed: 24.09.2021	
	architecture   urban design email: info@omahonypike.com tel: +353 1 202 7400 fax: +353 1 283 0822 www.omahonypike.com			Cork 26 South Mall Cork City Co. Cork T12 R2RV Ireland	Drawn By: Model No.: Purpose:		Current Rev.: 1-ZZ-DR-A-2400	
	Project: Location: Client:	Location: Leopardstown Road, Dublin 18						
Figured dimensions only to be used. This drawing is copyright of O'Mahony Pike Architects Ltd. All information is shared as per approved use in accordance with BS1192(2007) + A2(2016), Table 5; Standard Codes for Suitability of Models and Documents. If 'Information Approval Check' is empty, this information has been shared at SO - WIP.	eet 1 of 4	Suitability - Checked By						





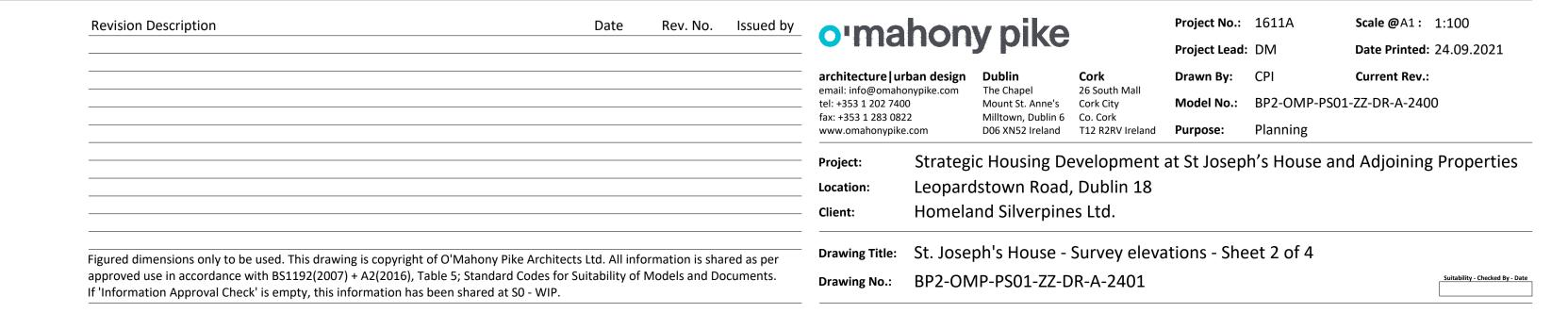


SURVEY ELEVATION 03 - NORTH EAST SCALE 1:100

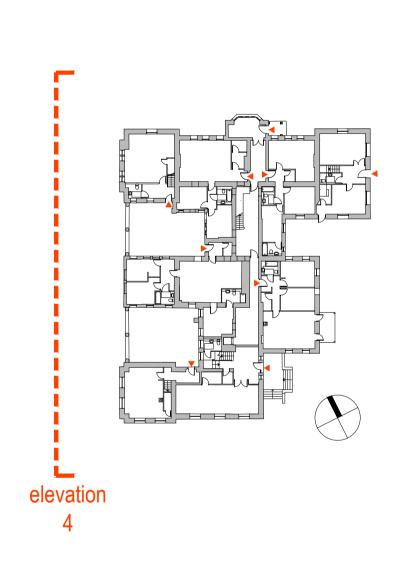
#### NOTE:

- ORIGINAL SURVEY INFORMATION FROM MURPHY SURVEYS.
- DRAWING ASSEMBLED BY O' MAHONY PIKE
  DRAWINGS TO BE READ IN CONJUNCTION WITH
- CONSERVATION ARCHITECTS REPORT

#### ST. JOSEPH'S HOUSE - SURVEY ELEVATIONS - SHEET 2 OF 4



+87.63



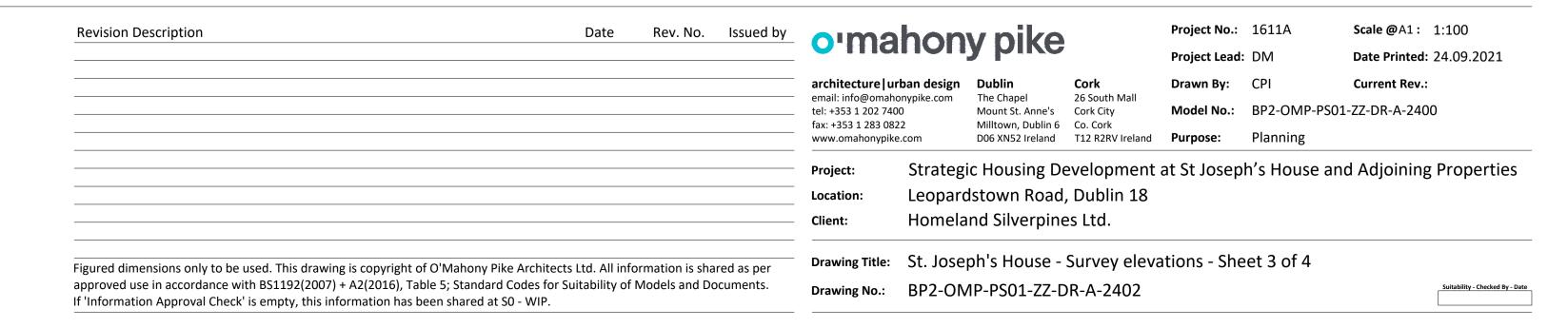


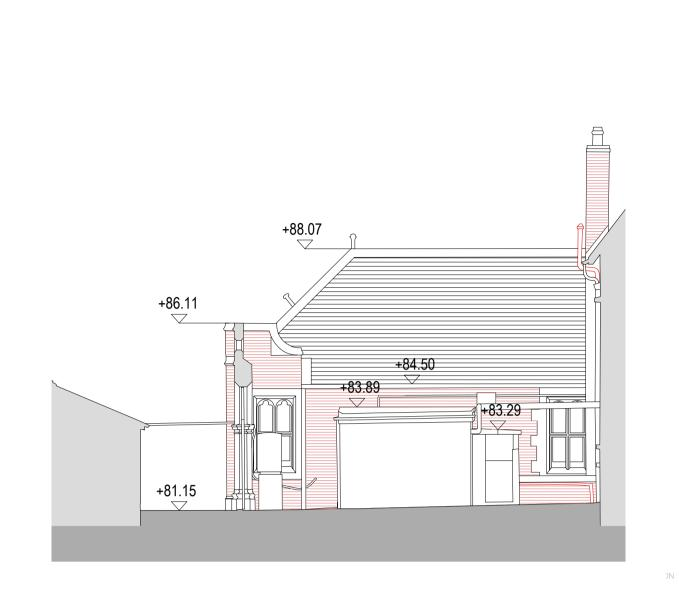
SURVEY ELEVATION 04 - NORTH WEST SCALE 1:100

#### NOTE:

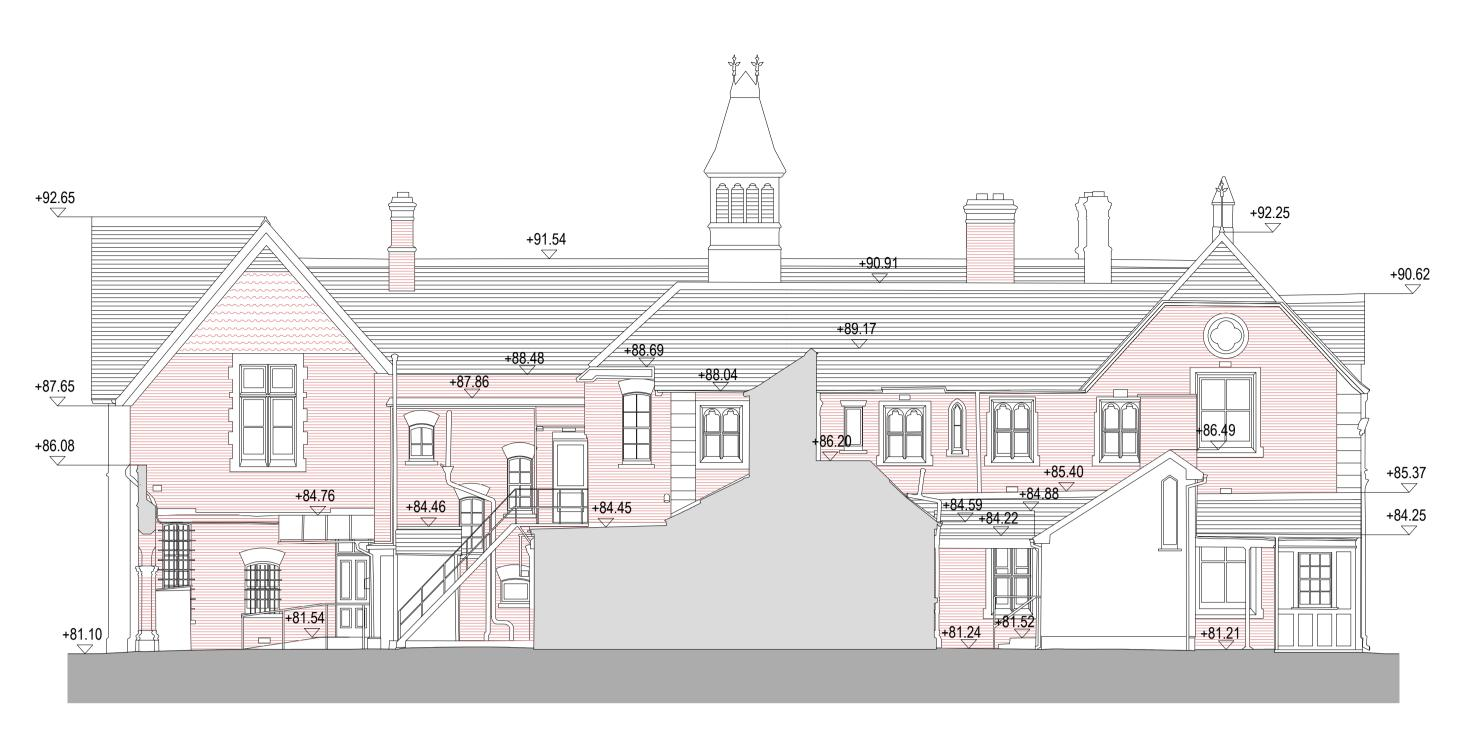
- ORIGINAL SURVEY INFORMATION FROM MURPHY SURVEYS.
- DRAWING ASSEMBLED BY O' MAHONY PIKE DRAWINGS TO BE READ IN CONJUNCTION WITH
- CONSERVATION ARCHITECTS REPORT

#### ST. JOSEPH'S HOUSE - SURVEY ELEVATIONS - SHEET 3 OF 4

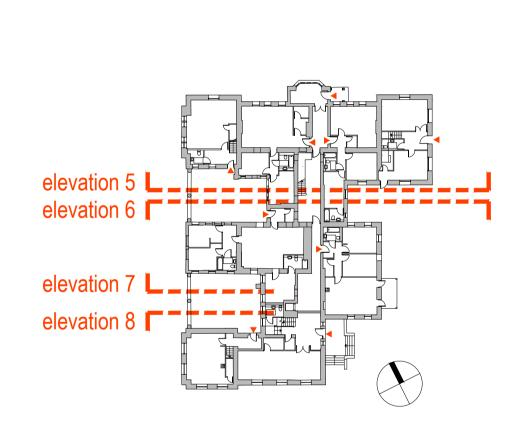


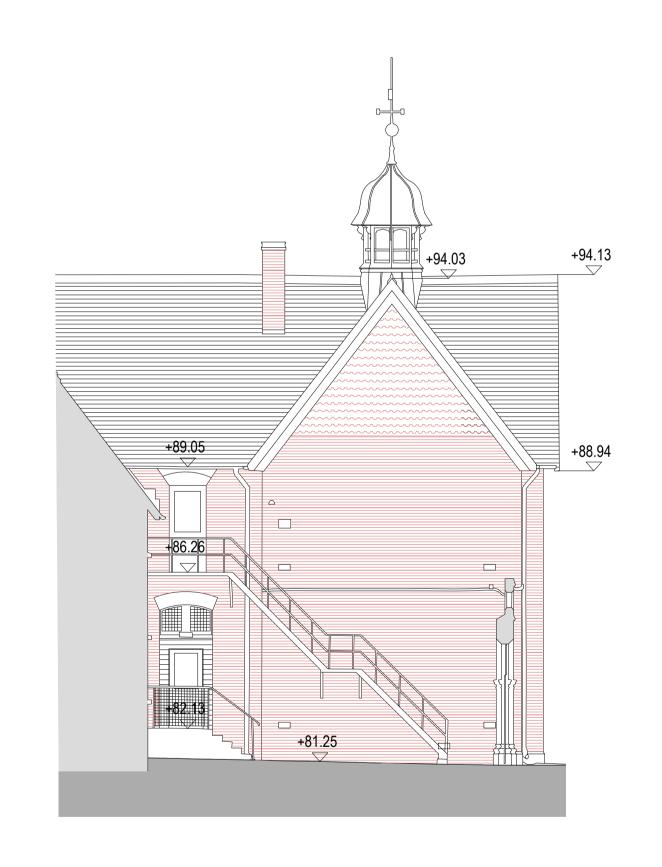


SURVEY ELEVATION 07 - SCALE 1:100



SURVEY ELEVATION 05 - SCALE 1:100





+88.77

- ORIGINAL SURVEY INFORMATION FROM MURPHY SURVEYS. SURVEY ELEVATION 08 - SCALE 1:100
- DRAWING ASSEMBLED BY O' MAHONY PIKE
  DRAWINGS TO BE READ IN CONJUNCTION WITH CONSERVATION ARCHITECTS REPORT

SURVEY ELEVATION 06 - SCALE 1:100

#### ST. JOSEPH'S HOUSE - SURVEY ELEVATIONS - SHEET 4 OF 4

Revision Description Date Rev. No.	Issued by	oʻma	o·mahony pike				1611A : DM	Scale @A1: 1:100  Date Printed: 24.09.20021		
	email: info@on tel: +353 1 202 fax: +353 1 283	architecture   urb email: info@omahor tel: +353 1 202 7400 fax: +353 1 283 0822 www.omahonypike.	nypike.com	<b>Dublin</b> The Chapel Mount St. Anne's Milltown, Dublin 6 D06 XN52 Ireland	Cork 26 South Mall Cork City Co. Cork T12 R2RV Ireland	Drawn By: Model No.: Purpose:		Current Rev.: 01-ZZ-DR-A-2400		
		Location: Leopardstown Road, Dublin 18								
Figured dimensions only to be used. This drawing is copyright of O'Mahony Pike Architects Ltd. All information is share approved use in accordance with BS1192(2007) + A2(2016), Table 5; Standard Codes for Suitability of Models and Doc If 'Information Approval Check' is empty, this information has been shared at SO - WIP.	•		St. Joseph's House - Survey elevations - Sheet 4 of 4 BP2-OMP-PS01-ZZ-DR-A-2403							